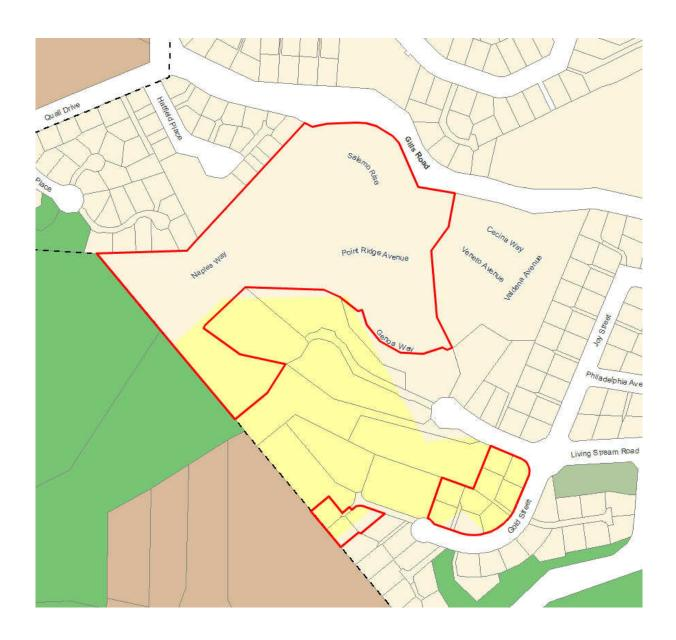


Subject Site	3, 5, 7, 9, 11, 13, 15, 50, 52 & 54 Gold Street Albany Heights
(if applicable)	6 & 8 Living Stream Road Albany Heights
	Genoa Way, Point Ridge Avenue, Salerno Rise, Naples Way
Legal Description	Lot 37 DP 210565
(if applicable)	Lot 36 DP 210565
	Lot 35 DP 210565
	Lot 34 DP 210565
	Lot 33 DP 210565, Lot 110 DP 210565 1/2sh 94m2
	Lot 32 DP 210565, Lot 110 DP 210565 1/2sh 94m2
	Lot 31 DP 210565
	Lot 25 DP 210565, Lot 108 DP 210565 1/9sh 441m2
	Lot 26 DP 210565, Lot 108 DP 210565 1/9sh 441m2, Lot 109 DP 210565
	1/2sh 38m2
	Lot 27 DP 210565, Lot 108 DP 210565 1/9sh 441m2, Lot 109 DP 210565
	1/2sh 38m2
	Lot 38 DP 210565
	Lot 39 DP 210565
	Lot 202 DP 379101
Description of	Rezone areas outlined in red from Large Lot zone to Single House zone
change	

Subject Site	56, 60 & 64 Gold Street Albany Heights
(if applicable)	12, 23, 27 & 31 Living Stream Road Albany Heights
	R 8 Living Stream Road Albany Heights
	R 20 Gills Road Albany Heights
Legal Description	Lot 28 DP 210565, Lot 108 DP 210565 1/9sh 441m2
(if applicable)	Lot 29 DP 210565, Lot 108 DP 210565 1/9sh 441m2
	Lot 30 DP 210565, Lot 108 DP 210565 1/9sh 441m2
	Lot 1 DP 379101, Lot 15 DP 379101 1/3sh 1117m2
	Lot 5 DP 379101
	Lot 4 DP 379101, Lot 15 DP 379101 1/3sh 1117m2
	Lot 3 DP 379101, Lot 15 DP 379101 1/3sh 1117m2
	Lot 13 DP 379101
	Lot 12 DP 379101
Description of	Rezone areas outlined in blue from Single House zone to Large Lot zone
change	-





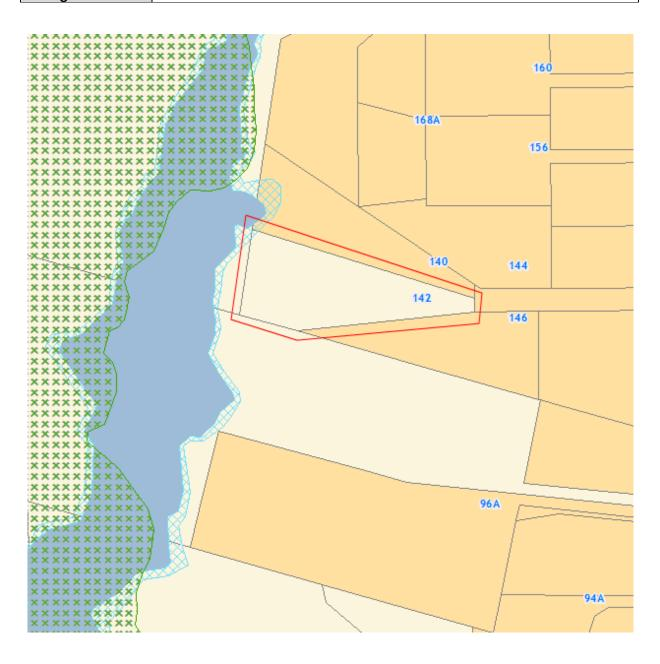


Subject Site	70 Manuka Road, Glenfield
(if applicable)	68 Manuka Road, Glenfield
	64 Manuka Road, Glenfield
	5 Noeleen Street, Glenfield
	27 Easton Park Parade, Glenfield
Legal Description	Lot 18 DP40931
(if applicable)	Lot 17 DP40931
	Lot 15 DP40931
	Lot 2 DP66532
	Lot 68 DP57914
Description of	Rezone from Single House zone to Mixed Housing Suburban zone
change	



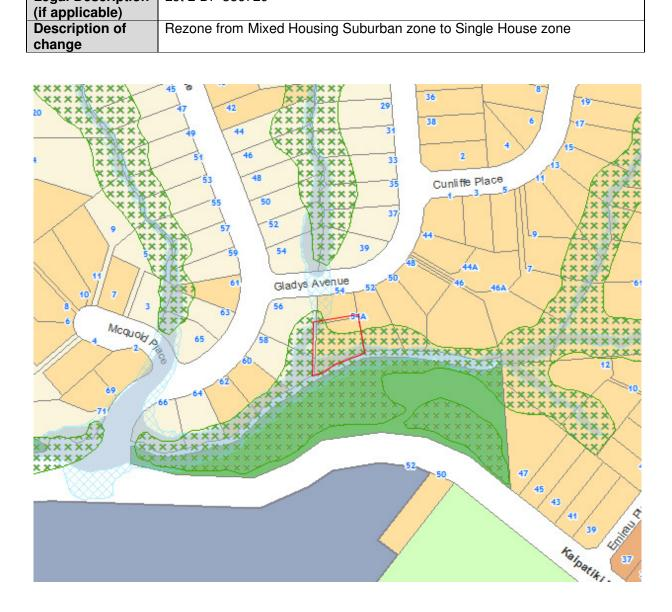


Subject Site	142 Verbena Road, Birkdale
(if applicable)	
Legal Description	Lot 14 DP 68628, Lot 18 Dp 68629 1/4sh 371m2
(if applicable)	·
Description of	Rezone from Single House zone to Mixed Housing Suburban zone
change	



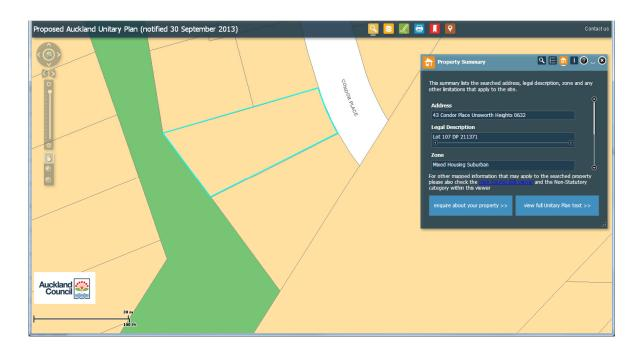


Subject Site	54A Gladys Avenue, Glenfield
(if applicable)	
Legal Description	Lot 2 DP 386729
(if applicable)	
Description of	Rezone from Mixed Housing Suburban zone to Single House zone
change	



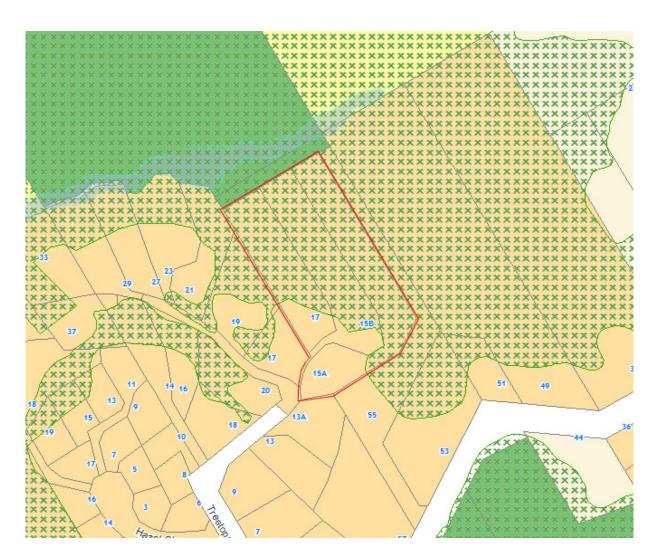


Subject Site (if applicable)	43 Condor Place Unsworth Heights 0632
Legal Description (if applicable)	Lot 107 DP 211371
Description of change	Rezone from Mixed Housing Suburban to Single House



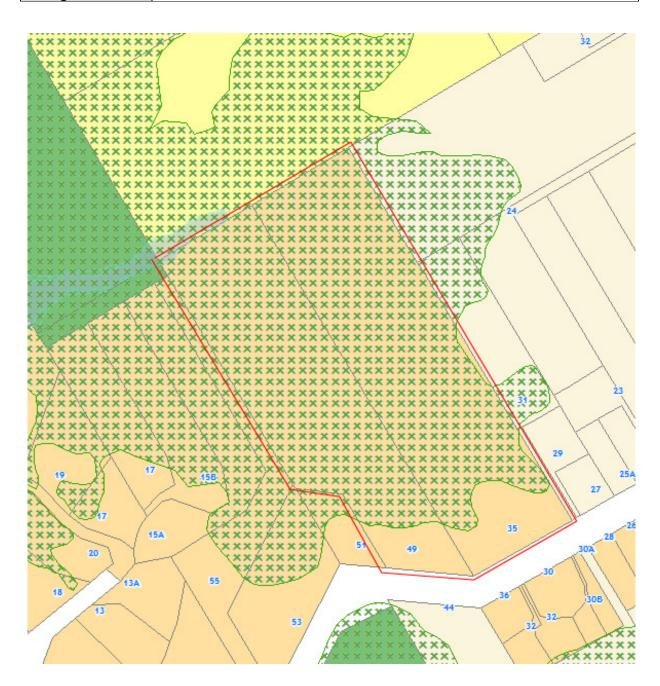


Subject Site	15A, 15B and 17 Treetops Way, Bayview
(if applicable)	
Legal Description	Lot 3 DP 330729
(if applicable)	Lot 3 DP 180211
	Lot 4 DP 180211
Description of	Rezone from Mixed Housing Suburban zone to Single House zone
change	





Subject Site	35 and 49 Glendhu Road, Bayview
(if applicable)	
Legal Description	Lot 4 DP 2093
(if applicable)	Lot 2 DP 63070
Description of	Rezone from Mixed Housing Suburban zone to Single House zone
change	





Subject Site (if applicable)	Open Space beside 3310 Kaipara Coast Highway Glorit 0984
Legal Description (if applicable)	Section 2 SO 440005
Description of change	Parcel mistakenly zoned Public Open Space – Conservation should be Strategic Transport Corridor



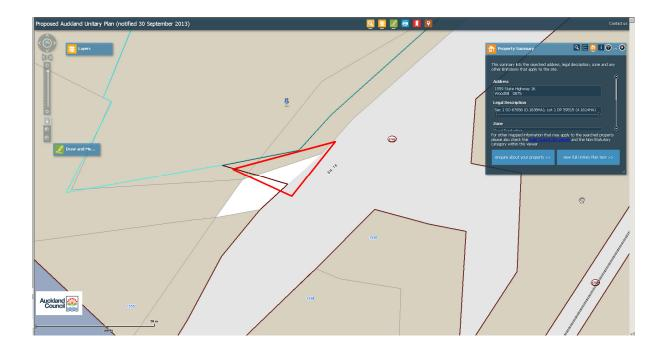


Subject Site (if applicable)	Land adjacent 2677 Kaipara Coast Highway
Legal Description (if	Pt Sec 2 SO 46051, Kaipara Coast Highway
applicable)	Araparera 0984
Description of change	Rezone to Strategic Transport Corridor



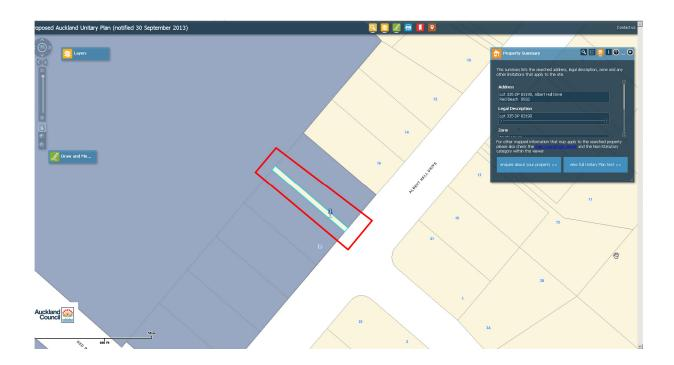


Subject Site (if	Land adjacent to 1559 State Highway 16
applicable)	Beneath designation ID 6766, State Highway 16
Legal Description (if applicable)	Adjacent to - Section 1 SO 67656
Description of change	Rezone identified land to Strategic Transport Corridor zone



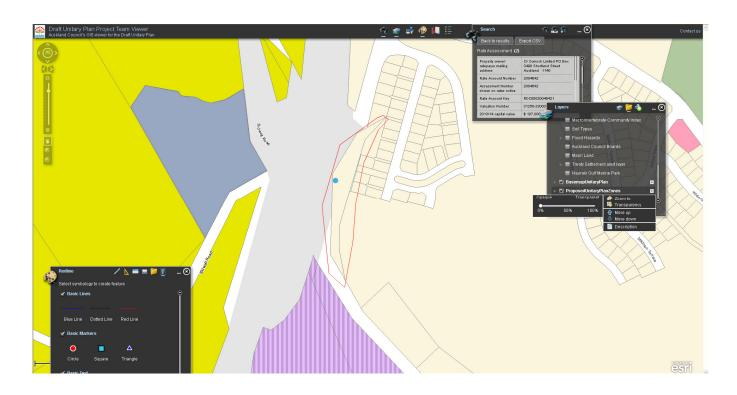


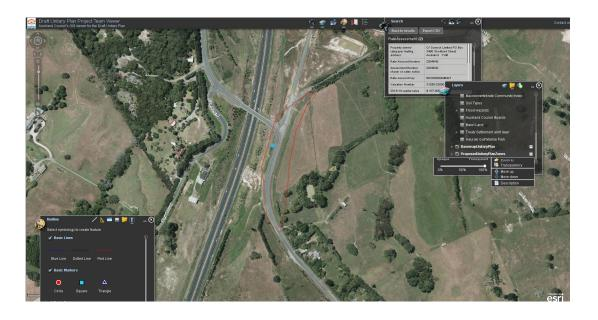
Subject Site (if applicable)	20 Albert Hall Drive, Red Beach
Legal Description (if applicable)	Lot 335 DP 83190
Description of change	Change zoning from 'Single House' to 'Special Purpose - School'





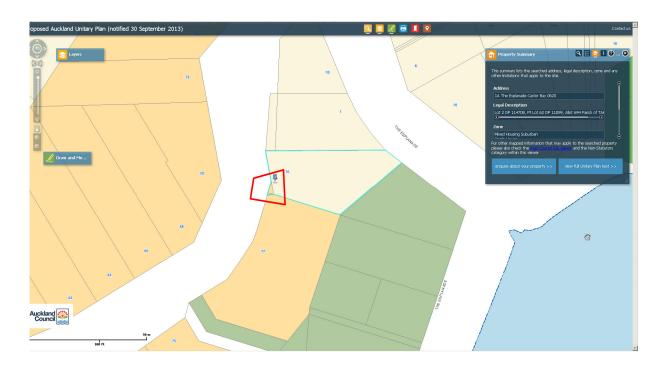
Subject Site (if applicable)	Silverdale
Legal Description (if applicable)	(Adjacent to) Lot 585 DP 461906
Description of change	Rezone parcels to road







Subject Site (if applicable)	1A The Esplanade Castor Bay 0620
Legal Description (if	(Lot 2 DP 114708
applicable)	Allotment 694 PSH OF Takapuna
Description of change	Rezone corners of parcel to Single House





Subject Site (if applicable)	17A Kenmure Avenue
Legal Description (if applicable)	Pt Lot 21 DP38854
Description of change	Rezone the parcel to 'Single House'



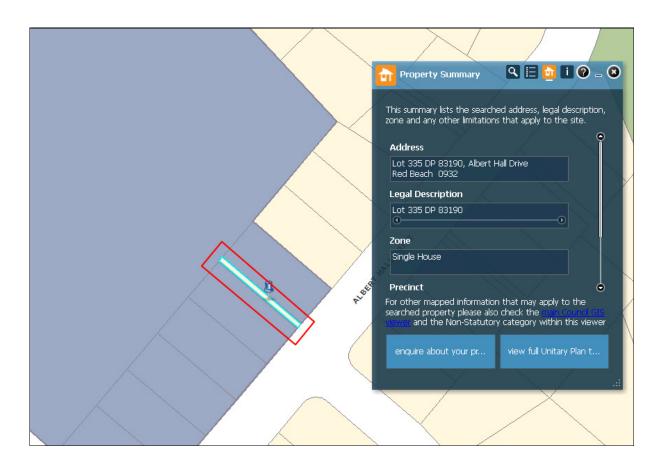


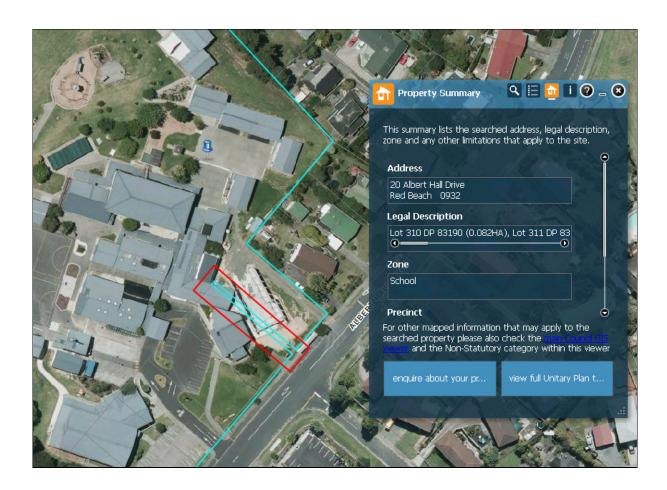
Subject Site (if applicable)	Near 17 Valerie Close
Legal Description (if	Pt Allotment 72 PSH OF Mahurangi
applicable)	Pt Allotment 73 PSH OF Mahurangi
Description of change	Rezone the parcel to 'Future Urban.





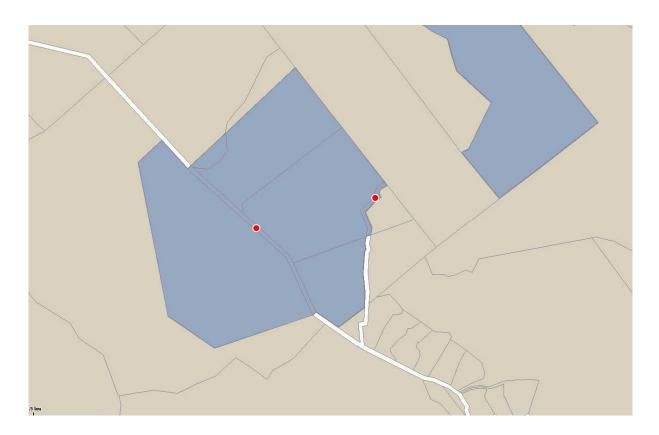
Subject Site (if applicable)	20 Albert Hall Drive, Red Beach
Legal Description (if applicable)	Lot 335 DP 83190
Description of change	Change zoning to 'School'







Subject Site (if applicable)	Matakana Valley Road
Legal Description (if applicable)	Lot 12 DP 151842 Lot 1 DP 171690 Lot 13 DP 151842
Description of change	Rezone 'Special purpose' into road.



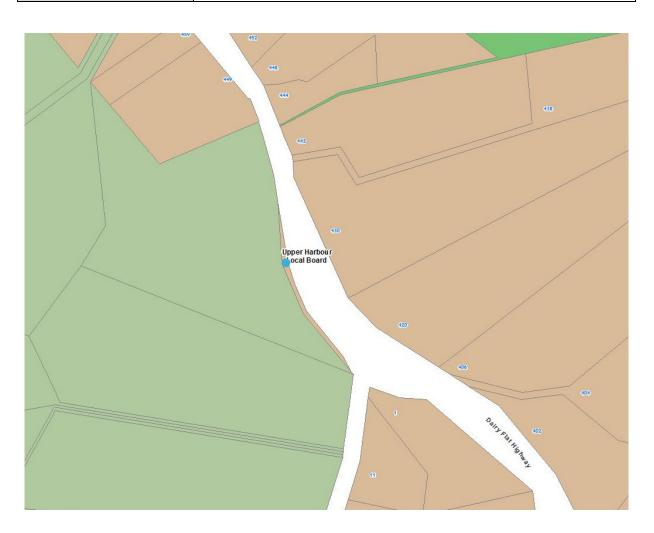


Subject Site (if applicable)	463 Dairy Flat Highway
Legal Description (if applicable)	Section 1 SO 64453
Description of change	Rezone 'Countryside Living' into Open Space - Informal





Subject Site (if applicable)	Adjacent to 1A Tapu Road, Huapai
	Designation ID 6766 (State Highway 16)
Legal Description (if applicable)	Adjacent to Lot 2 DP 154498
Description of change	Rezone Tapu Road as Road Zone



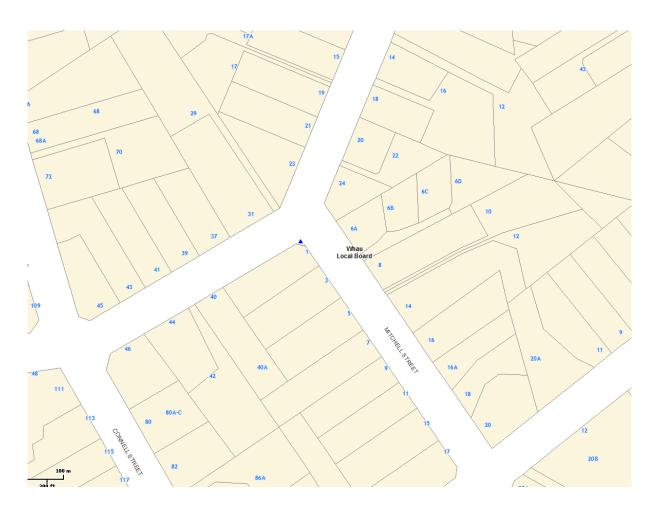


Subject Site (if applicable)	Drive way of 3-9 Jezero Drive Massey
Legal Description (if applicable)	Lot 35 DP 421206
Description of change	Zoning for the driveway needs to be 'Mixed Housing Urban'.



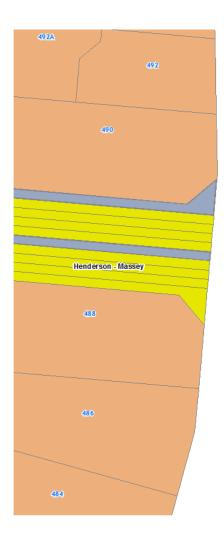


Subject Site (if applicable)	1 Mitchell Street Massey
Legal Description (if applicable)	Lot 6 DP 22460
Description of change	Zoning for the property needs to be 'Single House'

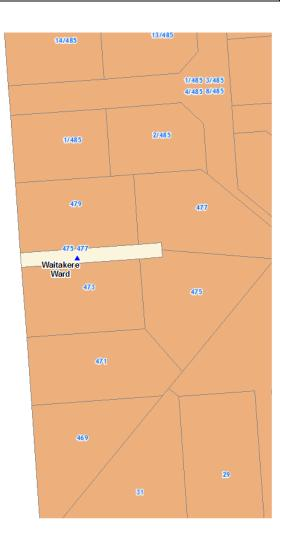




Subject Site (if applicable)	477 Don Buck Road Massey
Legal Description (if applicable)	Lot 7 DP 171197
Description of change	Zoning for the property needs to be 'Mixed Housing Urban'.









Subject Site (if applicable)	Near 211 Spur Road
Legal Description (if applicable)	Pt Allotment 83 PSH OF Okura
Description of change	Change zoning of the parcel to Road



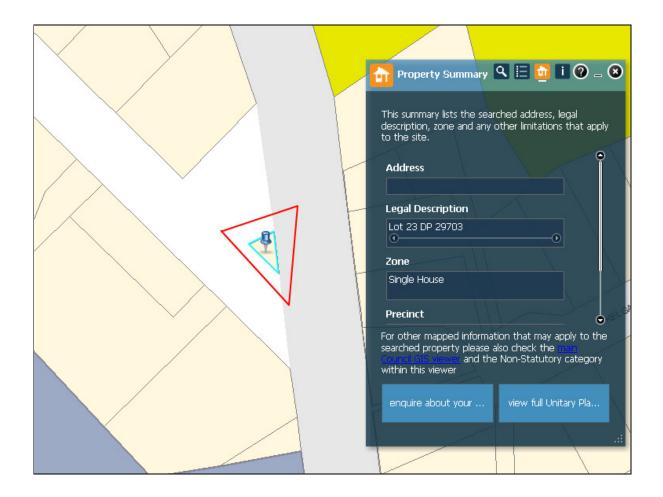


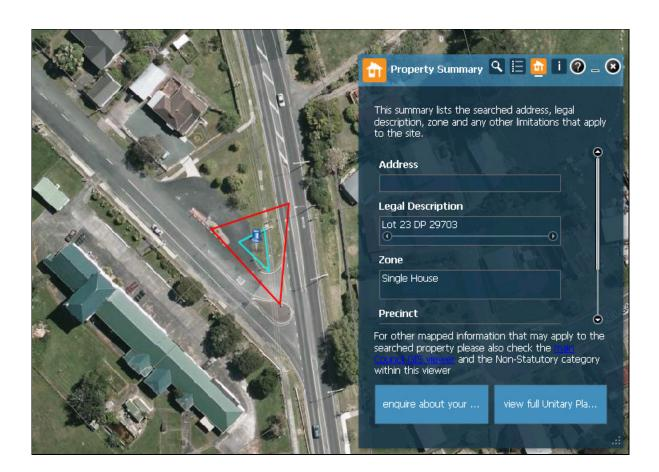
Subject Site (if applicable)	81 Pupuke Road Northcote
Legal Description (if applicable)	Pt Lot 2 DP 49208
Description of change	Change zoning of the narrow parcel to 'Mixed Housing Urban'





Subject Site (if applicable)	Near 3 School Road, Wellsford
Legal Description (if applicable)	Lot 23 DP 29703
Description of change	Change zoning of the small parcel to 'Road'





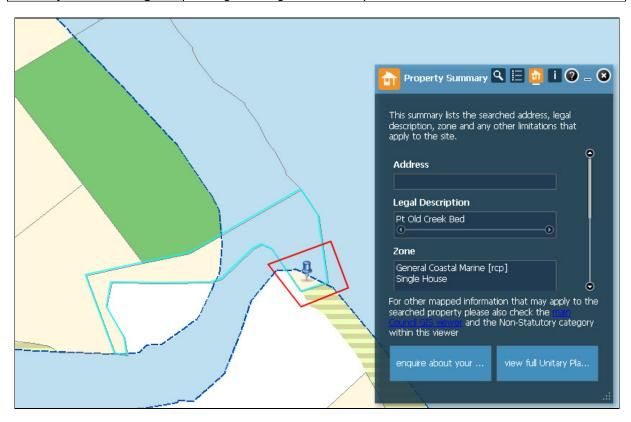


Subject Site (if applicable)	29 Lynden Avenue, Hillcrest
Legal Description (if applicable)	Lot 37 DP 55584, Lot 3 DP 86523
Description of change	Change zoning of this parcel from 'Mixed Housing Suburban to 'Single House'.



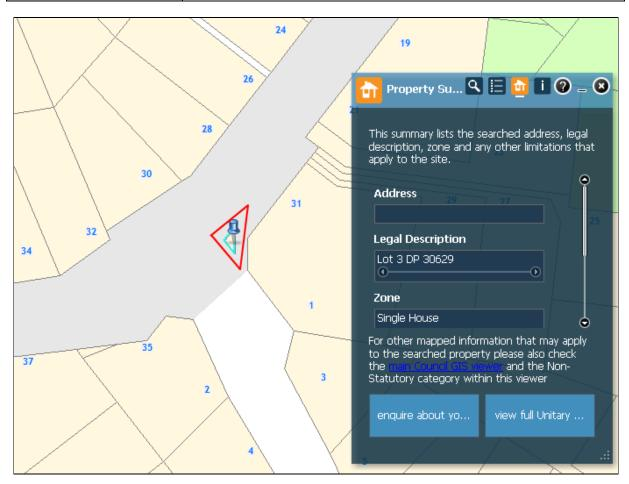


Subject Site (if applicable)	Near 25 Huntly Road Campbells Bay
Legal Description (if applicable)	Pt Old Creek Bed
Description of change	Change Zoning of the small parcel to 'Coastal Transition'.



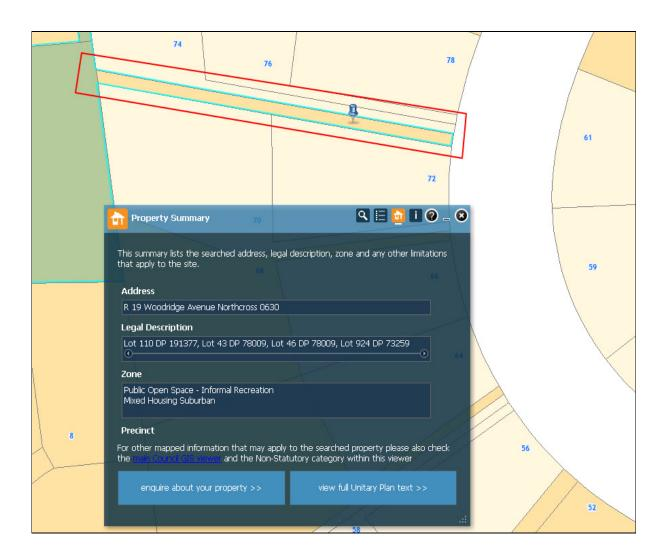


Subject Site (if applicable)	Near 31 Port Albert Road, Wellsford
Legal Description (if applicable)	Lot 3 DP 30629
Description of change	Change zoning of the parcel to 'Strategic Transport Corridor'





Subject Site (if applicable)	72 Stapleford Crescent, Browns Bay
Legal Description (if applicable)	Lot 924 DP 73259
Description of change	Change zoning of the parcel to 'Public Open Space - Informal Recreation'



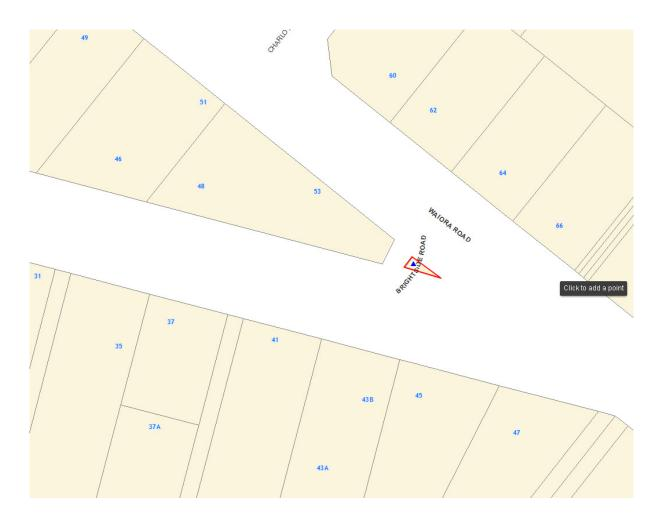


Subject Site (if applicable)	92 Raleigh Road Northcote
Legal Description (if applicable)	Pt Lot 1 DP 36204, Pt Lot 2 DP 36204
Description of change	Change zoning of this parcel from 'Mixed Housing Suburban' to 'Mixed Housing Urban.





Subject Site (if applicable)	Near 64 Waiora Road
Legal Description (if applicable)	LOT 76 DP 35332
Description of change	Change zoning of this parcel from 'Single House' to 'Road'.



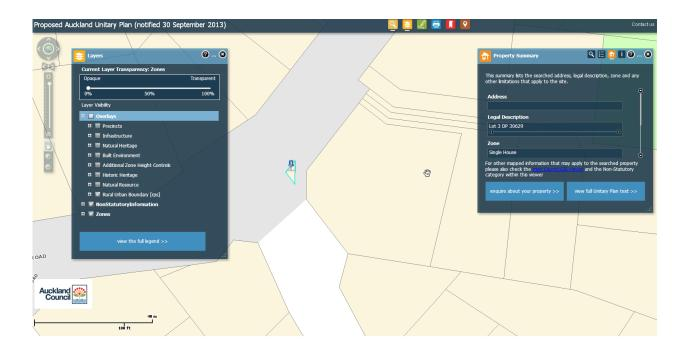


Subject Site (if applicable)	Near 473 Albany Highway Albany
Legal Description (if applicable)	Lot 2 DP 70826
Description of change	Remove the 'Mixed Use' zone and correct the 'Public Open Space – Conservation' here.



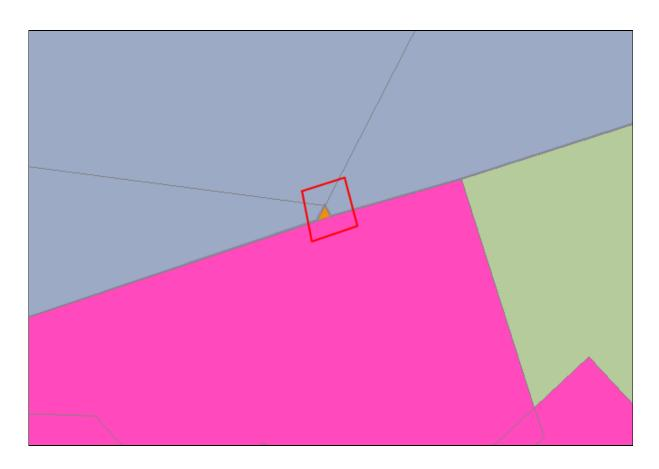


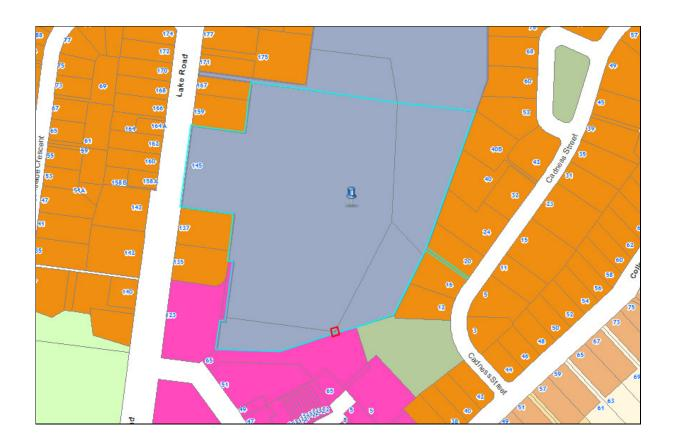
Subject Site (if applicable)	Near 31 Port Albert Road Wellsford
Legal Description (if	Lot 3 DP 30629
applicable)	
Description of change	Rezone from Single House to Road





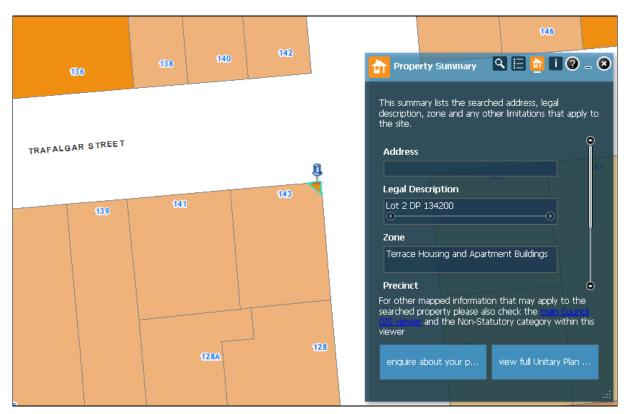
Subject Site (if applicable)	145-157 Lake Road Northcote
Legal Description (if applicable)	Pt Allotment 49 PSH OF Takapuna
Description of change	Change zoning of the small parcel to 'School'.







Subject Site (if applicable)	143 Trafalgar Street, Onehunga
Legal Description (if applicable)	Pt Allotment 49 PSH OF Takapuna
Description of change	Change zoning of the small corner parcel to 'Mixed Housing Urban'







Subject Site (if applicable)	2163 East Coast Road, Stillwater. The Memorial Park.
Legal Description (if applicable)	Lot 2 DP 437303
Description of change	Rezone from Future Urban Zone to Special Purpose Cemetery Zone

